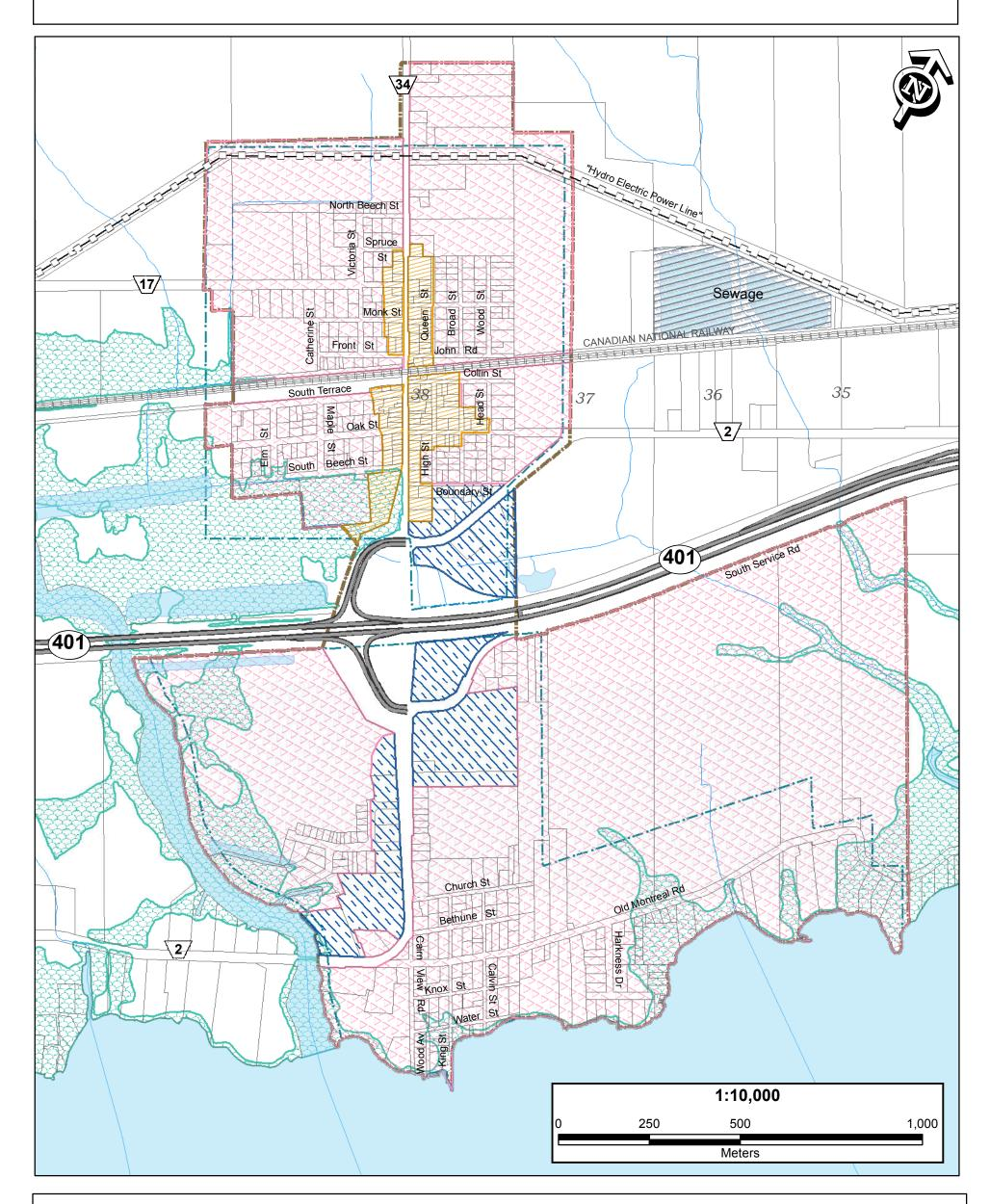


SCHEDULE A6c

South Lancaster/Lancaster



LEGEND

Boundaries (Land Use Designation)

Urban Settlement Area **Urban Service Limit** Ĭ

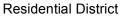
Settlement Areas (Land Use Designation)



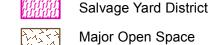
i.....



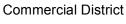






















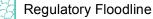
Provincially Significant Wetland

Special Land Use District (See Table 9.1.5 of the OP Text)

Airport District

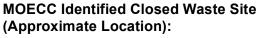
Environmental Protection Lands (Constraint Overlay)





- **Organic Soils**

Unstable Slope



 $\langle c \rangle$ **Closed Waste Site**

Infrastructure







Sewage Lagoon

Produced by the United Counties of Stormor Dundas and Glengarry, Transportation and Planning Services with Data supplied under Licence by Members of the Ontario Geospatial Data Exchange © November 17, 2015